

KEY FACTS FOR BUYERS

Ash Lodge, 15, Churchfield Road, Walton-on-thames, KT12

September 2021



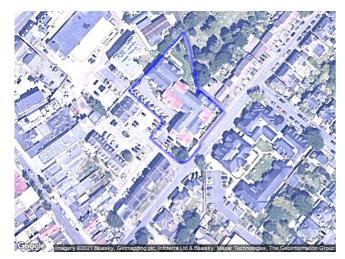
A guide to this property and the local area

James Neave





PROPERTY OVERVIEW ASH LODGE, 15, CHURCHFIELD ROAD, WALTON-ON-THAMES, KT12




Boundary (Land Registry Title Plan)

PROPERTY KEY FACTS

Flat / Maisonette	;
-------------------	---

Floor Area:	527.43 ft ² 49.00 m ²
Plot Size:	0.80 acres
Council Tax Band:	С
Annual Cost:	£1,836.40
Land Registry Title Number:	SY718361
Tenure:	Freehold
£/sqft:	£622.30







PLANNING HISTORY

No Planning Records Available

James Neave



PROPERTY OVERVIEW PHOTO GALLERY

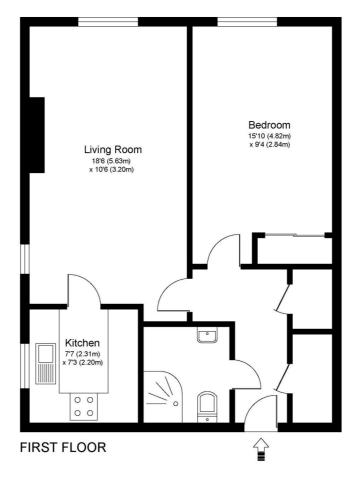


James Neave



PROPERTY OVERVIEW FLOORPLANS

ASH LODGE, WALTON ON THAMES, KT12



Approximate Gross Internal Floor Area: 47 m sq / 510 sq ft

Whilst every attempt has been made to ensure the accuracy of the floor plan contained here, measurements of doors, windows and rooms are approximate and no responsibility is taken for any error, omission or misstatements. These plans are not to scale and are for representation purposes only as defined by RICS Code of Measuring Practice and should be used as such by any prospective purchaser. Specifically no guarantee is given on total square footage of the property if quoted on this plan. Any figure given is for initial guidance only and should not be relied on as a basis of valuation.

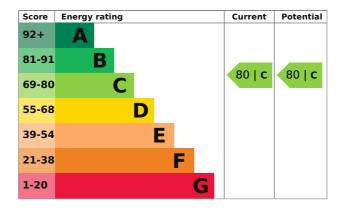


38 High Street Walton on Thames Surrey KT12 1DE 01932 221 331 hannah@jamesneave.co.uk www.jamesneave.co.uk

Powered by

PROPERTY OVERVIEW





James Neave



LOCAL AREA NEARBY SCHOOLS & RATINGS

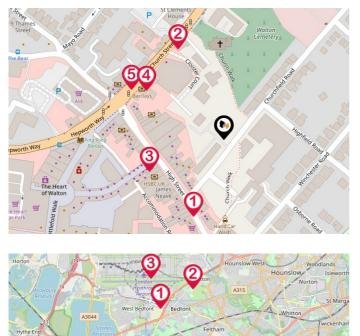


Pin	School Details	Rating	Pupils	Distance	Nursery	Primary	Secondary	College	Private
1	Ashley Church of England Primary School	-	567	0.16 Miles					
2	Westward School	-	125	0.53 Miles					
3	The Danesfield Manor School	-	129	0.71 Miles					
4	Grovelands Primary School	Good	513	0.72 Miles					
5	Walton Oak Primary School	-	473	0.77 Miles					
6	Three Rivers Academy	Good	1039	1.08 Miles					
7	Cleves School	-	720	1.1 Miles					
8	Halliford School	-	419	1.18 Miles					
9	Bell Farm Primary School	Good	660	1.21 Miles					
10	Thamesmead School	Good	1013	1.23 Miles					
11	Cardinal Newman Catholic Primary School	Good	405	1.27 Miles					
12	Walton Leigh School	Outstanding	79	1.33 Miles					
13	Oatlands School	Outstanding	268	1.37 Miles					
14	North East Surrey Secondary Short Stay School	Good	31	1.43 Miles					
15	St Nicholas CofE Primary School	Good	557	1.54 Miles					
16	St James CofE Primary School	Good	447	1.57 Miles		Image: A start of the start			
17	Beauclerc Infant and Nursery School	Good	152	1.68 Miles					

James Neave



LOCAL AREA NEAREST TRANSPORT LINKS



BUS STOPS/STATIONS

- 1 High Street | 0.08 miles
- 2 Church Street | 0.09 miles
- 3 High Street | 0.07 miles
- 4 Church Street | 0.08 miles
- 5 Church Street | 0.1 miles



- 1 Heathrow Terminal 4 Underground Station | 5.16 miles
- 2 Hatton Cross Underground Station | 5.59 miles
- 3 Heathrow Terminals 2 & 3 Underground Station | 6.09 miles



unbury-or Thames

Molesey

James Neave

Staines-upor

Chertsey

v Greet

Ashford

ennerton

38 High Street Walton on Thames Surrey KT12 1DE 01932 221 331 hannah@jamesneave.co.uk www.jamesneave.co.uk

NATIONAL RAIL STATIONS

- 1 Walton-on-Thames Rail Station | 0.91 miles
- 2 Hersham Rail Station | 1.35 miles
- 3 Shepperton Rail Station | 1.47 miles



LOCAL AREA NEAREST TRANSPORT LINKS



TRUNK ROADS/MOTORWAYS

- 1 M3 J1 | 2.3 miles
- 2 M25 J10 | 4.64 miles
- 3 M25 J11 | 4.03 miles
- 4 M4 J4A | 6.81 miles
- 5 M4 J3 | 7.31 miles
- 6 M25 J12 | 5.26 miles
- 7 M25 J14 | 7 miles
- 8 M3 J2 | 5.38 miles
- 9 M25 J13 | 6.28 miles
- 10 M25 J9 | 7.12 miles



AIRPORTS/HELIPADS

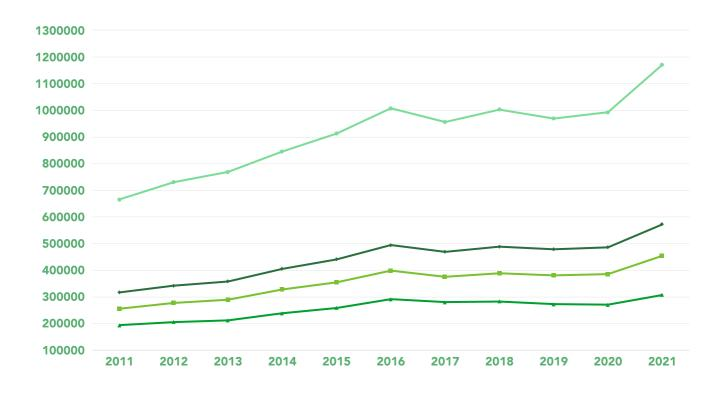
- 1 London Heathrow Airport | 6.31 miles
- 2 London Gatwick Airport | 19.31 miles
- 3 Biggin Hill Airport | 19.82 miles
- 4 London City Airport | 21.73 miles

James Neave



LOCAL MARKET HOUSE PRICE STATISTICS FOR KT12

10 YEAR HISTORY OF AVERAGE PRICES BY PROPERTY TYPE





James Neave



James Neave is committed to comprehensive property data being made available upfront to make the home buying and selling process quicker, easier and cheaper. Which is why they have partnered with Sprift, the UK's leading supplier of property specific data.

Data Partners:



Contains public sector information licensed under the Open Government Licence v3.0

The information contained in this report is for general information purposes only and to act as a guide to the best way to market your property and the asking price.

Sprift Technologies Limited aggregate this data from a wide variety of sources and while we endeavour to keep the information up to date and correct, we make no representations or warranties of any kind, express or implied, about the completeness, accuracy, reliability, of the information or related graphics contained in this report for any purpose. Any reliance you place on such information is therefore strictly at your own risk. In no event will we be liable for any loss or damage including without limitation, indirect or consequential loss or damage, or any loss or damage whatsoever arising from loss of data or profits arising out of, or in connection with, the use of this report.

Information produced by HM Land Registry. Crown copyright and database rights 2021